
December 2018



# Lucas Gold Project

# Lucas Township

#### Timmins-Cochrane Northern Ontario Canada



Certain statements contained in this presentation that are forwardlooking in nature are based on the current beliefs and assumptions of the Company's management.

When used in this presentation, the words "may," "could," "should," "anticipate," "believe," "estimate," "expect," "intend," "plan," "predict," and similar expressions and their variants may be used to identify forward-looking statements. Such statements are valid only as of today, and we disclaim any obligation to update this information.

These statements are subject to known and unknown risks and uncertainties that may cause actual future experience and results to differ materially from the statements made. These statements are based on our current beliefs and expectations as to such future outcomes.



#### DISCLOSURE OF EXPLORATION RESULTS & HISTORICAL ESTIMATES

- Exploration activities were conducted on Noble's Project 81 prior to the adoption of National Instrument 43-101 ("NI 43-101"), as well as more recently when NI 43-101 was in force.
- Historical Exploration results that pre-date the adoption of NI 43-101 do not comply with current definitions prescribed by NI 43-101 or the *Canadian Institute of Mining*, and are disclosed only as indications of the presence of nickel, VMS, gold and other minerals. The historical models and data sets used to prepare these historical estimates are not available to Noble, nor have they been verified under current standards. In order to verify these resources as current estimates, Noble will have to conduct additional exploration work to verify the historic data. An independent qualified person for the purposes of NI 43-101 has not done sufficient work to classify these historical estimates as a current mineral resources or mineral reserves and Noble is not treating the historical estimates as a current mineral resources or mineral reserves.
- For information concerning the historical results of exploration activities conducted on Project 81, readers are encouraged to review "NI 43-101 Technical Report on the Project 81 Area", a technical report prepared for the Company by Ulrich Kretschmar, Phd, PGeo., that is available on the Company's website (<u>http://www.noblemineralexploration.com</u>) and under the Company's profile on SEDAR (<u>www.sedar.com</u>). This is the most recent technical report prepared in respect of the Property, in accordance with National Instrument 43-101 (NI 43-101).
- Randy S.C. Singh, P.Geo. (ON), P.Eng (ON), Vice President, Exploration & Project Development for Noble Mineral Exploration Inc., is a "qualified person" as defined in NI 43-101, has reviewed and approved the disclosure of mineral exploration information contained in this presentation.

TSX.V:NOB

OTC.PK:NLPXF



## PRE AMBLE LUCAS GOLD PROJECT


TSX.V:NOB FWB:NB7 OTC.PK:NLPXF

•In 2018 Noble completed 15 NQ size diamond drill holes totaling 3,183.93m covering approximately 650m strike length of the 1700m Gold Mineralized structure/trend identified from 2012 and 2018 Airborne ElectroMagnetic and Differential Magnetic Surveys.

•Noble located 37 historical drill-hole collars in the field, and twinned 3 (three) of these historical drill holes, namely holes L80-04 with LUC 18-21, L80-13 with LUC18- 19 and L81-36 with LUC 18-20.

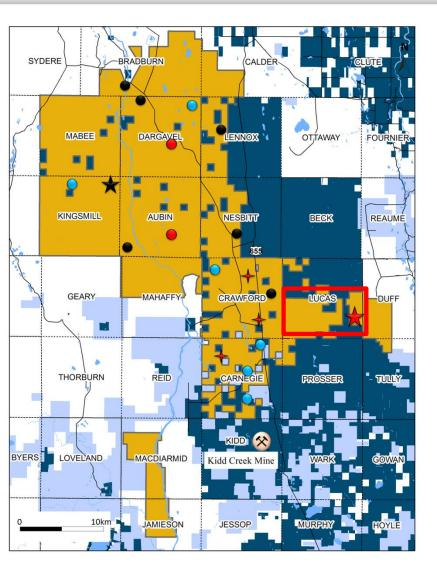
•The Lucas Gold Project has 6 discrete IP anomalous trends which require follow-up exploration. Only one such trend has been investigated by Diamond Drilling to date.

•Gold mineralization in the Lucas Gold Deposit is interpreted to be structurally controlled and occur as discrete lenses stacked within the pyrite + gold mineralized tuff unit.



## NOBLE PROJECT 81 79,000 HECTARES LAND PACKAGE DRILL READY TARGETS

TSX.V:NOB FWB:NB7 OTC.PK:NLPXF





- Drill Indicated Ni Targets
- Drill Indicated Au Targets

Gold Targets

VMS Targets

Lucas Au Zone

Kingsmill Ni-Co Deposit

Noble P81 Property Boundary

Other Claims

**Other Patents** 

Project 81's Area Play is a ~79,000 Ha Land Package

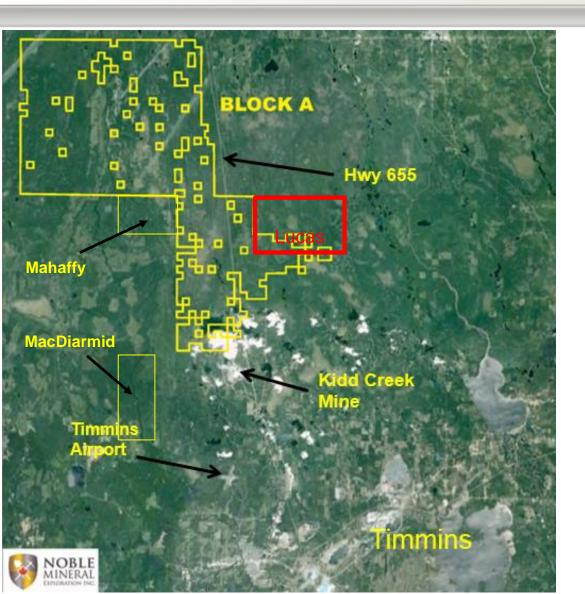
Located approximately 30 km north of Timmins world famous for >75mm oz. of Au production

2-3 km north of the world class Kidd Creek Mine celebrating its 52<sup>nd</sup> year of continuous production having produced >150mm tonnes of ore






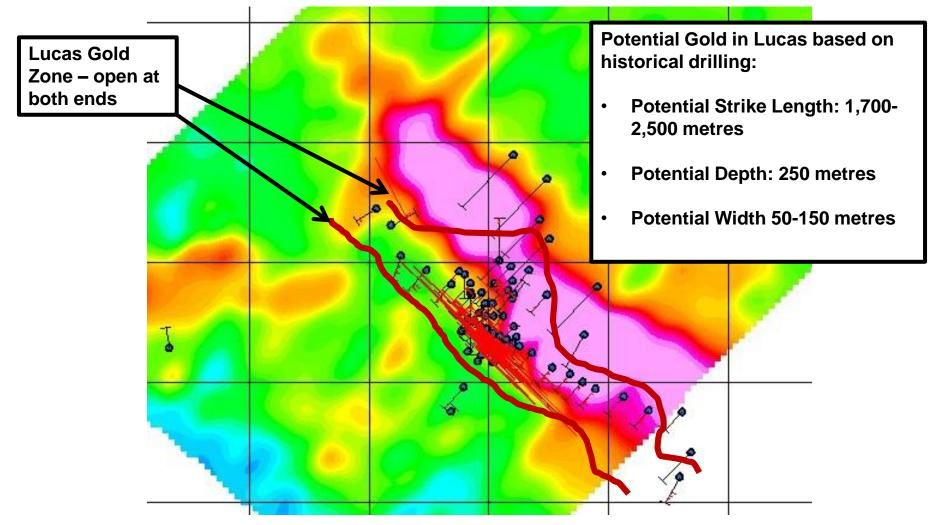
#### GOOGLE MAP SHOWING TIMMINS AREA INFRASTRUCTURE



- Significant industry services, supplies and infrastructure in place in Timmins with access by paved Highway 655
- Ample access to power and water
- MoU signed with First Nations
- Drill programs proposed for fall/winter 2018-2019



### LUCAS GOLD PROJECT LUCAS TOWNSHIP Historical Drilling with Gold Zone Outline



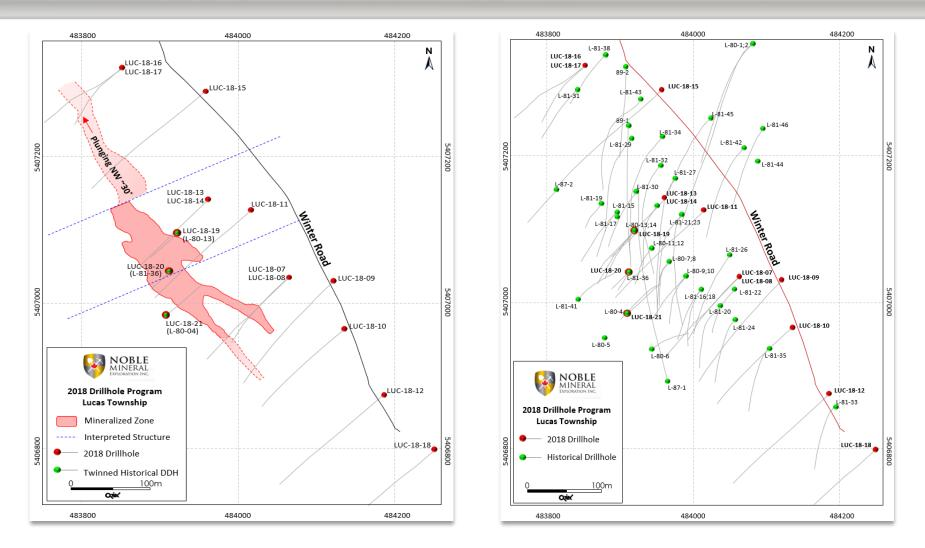
TSX.V:NOB

OTC.PK:NLPXF

FWB:NB7

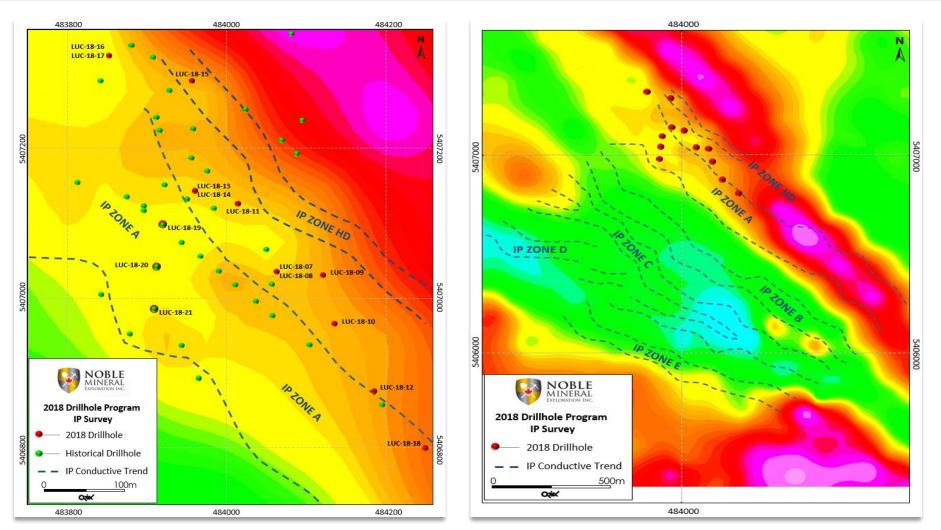


#### LUCAS GOLD PROJECT GOLD ZONE, 2018 DRILL HOLES & HISTORICAL DRILL HOLES LOCATION





#### LUCAS GOLD PROJECT IP SURVEY SHOWING PARALLEL ZONES





#### LUCAS GOLD PROJECT 2018 DRILL HOLE ASSAYS RESULTS

#### Noble's 2018 Drilling

	-	-	-		
DDH	GOLD (g/t)	Interval (meters)	From (meters)	To (meters)	
LUC-18-11	1.10	30.90	163.00	193.90	
Incl.	1.20	7.00	177.00	184.00	
And	4.33	5.15	188.75	193.90	
Incl.	5.05	2.75	188.75	191.50.	
Incl	5.79	1.40	192.50	193.90	
LUC-18-13	1.15	23.30	135.50	158.80	
Incl.	1.56	2.00	135.50	137.50	
Incl.	1.23	2.50	140.00	142.50	
Incl.	1.21	3.00	145.00	148.00	
Incl.	2.68	2.25	150.75	153.00	
Incl.	1.59	4.10	153.50	157.60	

#### Noble's 2018 Drilling

TSX.V:NOB FWB:NB7

OTC.PK:NLPXF

DDH	GOLD (g/t)	Interval (meters)	From (meters)	To (meters)	
LUC-18-14	0.58	4.70	142.30	147.00	
And	1.70	22.60	154.50	177.10	
Incl.	1.57	1.50	162.00	163.50	
Incl.	6.06	2.50	164.50	167.00	
Incl.	2.52	3.00	168.50	171.50	
Incl.	2.17	4.50	172.00	176.50	
LUC-18-19	0.50	7.50	105.00	112.50	
And	1.04	14.00	113.00	127.00	
And	2.55	10.00	128.00	138.00	
Incl.	4.40	1.50	128.00	129.50	
Incl.	2.78	6.30	131.00	137.30	



## LUCAS GOLD PROJECT 2018 DRILL HOLE ASSAYS RESULTS

Noble's 2018 Drilling

DDH	GOLD (g/t)	Interval (meters)	From (meters)	To (meters)	
LUC-18-20	1.42	5.00	57.50	62.50	
Incl.	1.87	1.50	57.50	59.00	
Incl.	1.54	2.00	60.00	62.00	
And	3.10	9.00	82.00	91.00	
Incl.	4.82	4.60	85.00	91.00	
Incl.	7.85	2.30	87.30	89.60	


Noble's 2018 Drilling

TSX.V:NOB

OTC.PK:NLPXF

FWB:NB7

DDH	GOLD (g/t)	Interval From (meters) (meters)		To (meters)	
LUC 18-21	1.84	9.50	70.00	79.50	
Incl.	3.21	3.00	73.00	76.00	
Incl.	1.60	3.00	76.50	79.50	
And	3.13	3.40	100.60	104.00	
Incl.	4.90	1.90	100.60	102.50	
And	1.52	28.00	108.00	136.00	
Incl.	2.48	9.50	108.00	117.50	
Incl.	4.20	3.25	110.25	113.50	
Incl.	2.51	2.50 114.00		116.50	
And	1.83	8.00	121.00	129.00	
Incl.	3.12	3.70	125.30	129.00	
And	0.95	6.80	158.00	164.80	
Incl.	1.68	2.00	2.00 158.00		
Incl.	1.39	1.80	163.50	164.80	




#### LUCAS GOLD PROJECT TWINNED HOLES COMPARISON TABLE

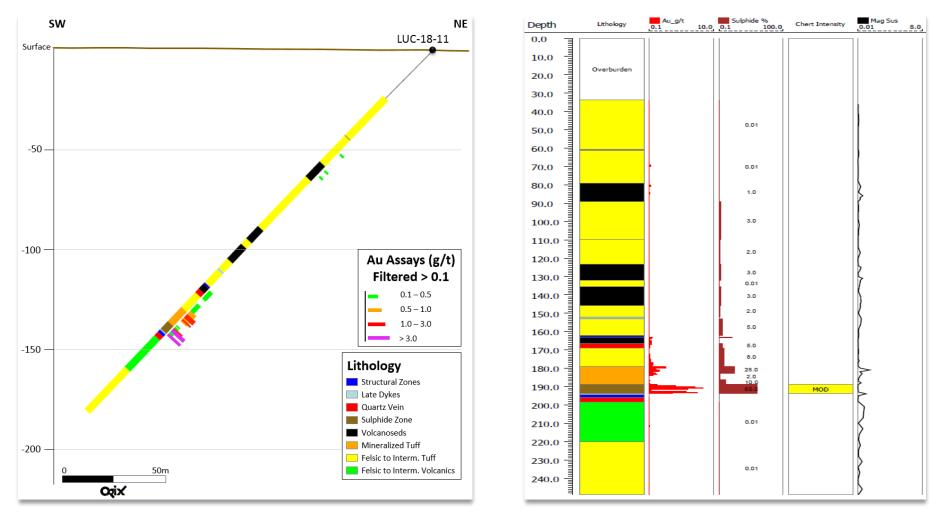
TSX.V:NOB FWB:NB7 OTC.PK:NLPXF


#### **Twinned Holes Comparison Table**

Noble's 2018 Drilling			Historical 1980's Drilling							
DDH	GOLD (g/t)	Interval (meters)	From (meters)	To (meters)	DDł	4	GOLD (g/t)	Interval (meters)	From (meters)	To (meters)
LUC-18-19	1.22	36.50	101.50	138.00	L-80-	13	1.42	33.46	99.06	131.06
Incl.	2.69	9.30	128.00	137.30	Incl	•	3.52	9.12	120.40	129.54
LUC-18-20	1.42	5.00	57.50	62.50	L-81-	36	1.66	5.18	54.25	59.44
And	2.03	15.00	76.00	91.00	And	k	2.17	15.52	75.9	91.44
Incl.	2.64	11.00	80.00	91.00	Incl	•	3.08	9.74	80.16	89.92
LUC-18-21	1.45	37.50	98.50	136.00	L-80-	04	2.77	35.89	98.45	134.42
Incl.	2.08	16.90	100.60	117.50	Incl	•	3.73	13.38	99.97	113.39
Incl.	1.21	13.50	118.00	131.50	Incl		3.26	13.54	117.96	131.52

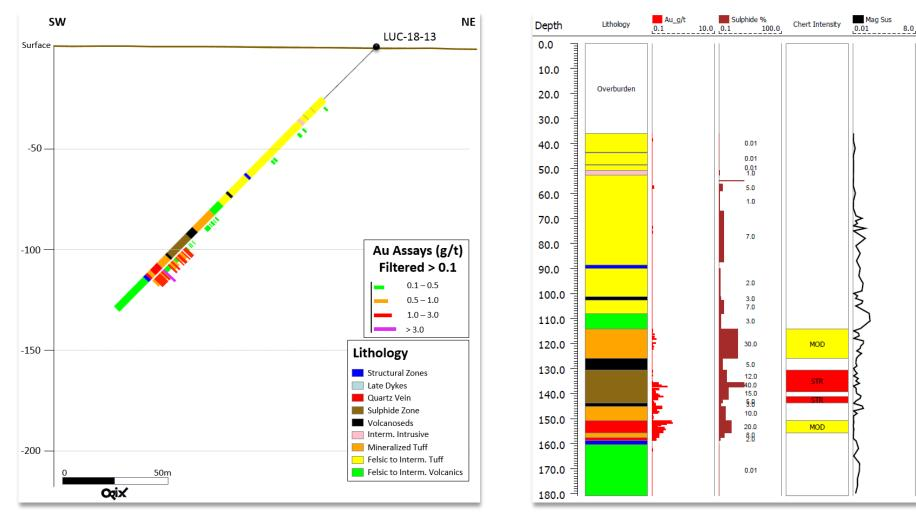



#### LUCAS GOLD PROJECT LUC 18-11 DRILL HOLE SECTION





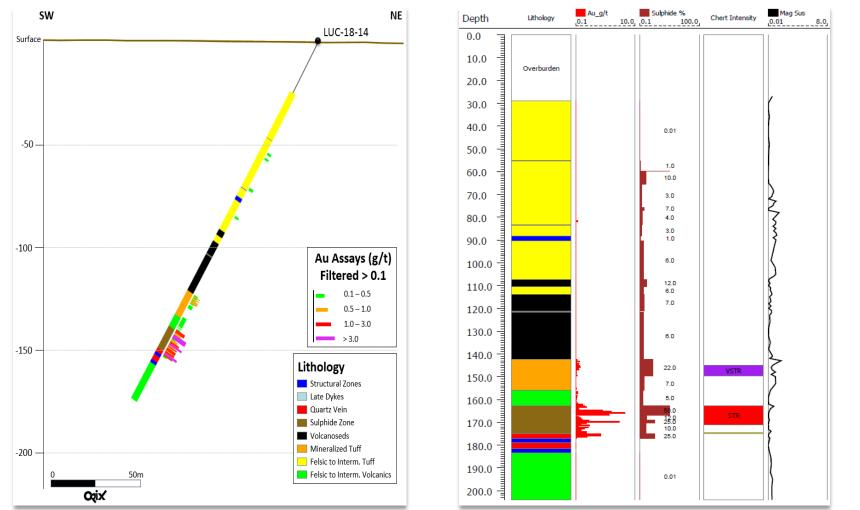
#### LUCAS GOLD PROJECT LUC 18-13 DRILL HOLE SECTION






#### LUCAS GOLD PROJECT LUC 18-14 DRILL HOLE SECTION

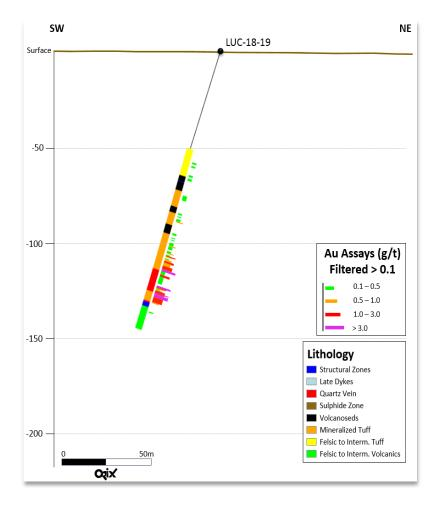
TSX.V:NOB FWB:NB7 OTC.PK:NLPXF

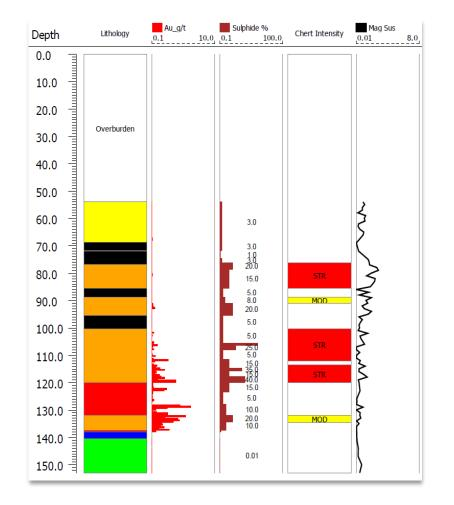



www.noblemineralexploration.com



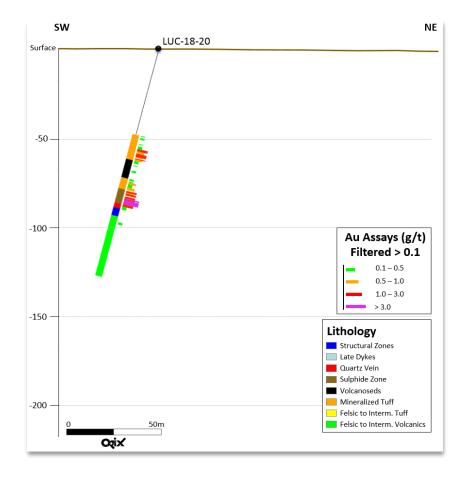
#### LUCAS GOLD PROJECT LUC 18-19 DRILL HOLE SECTION

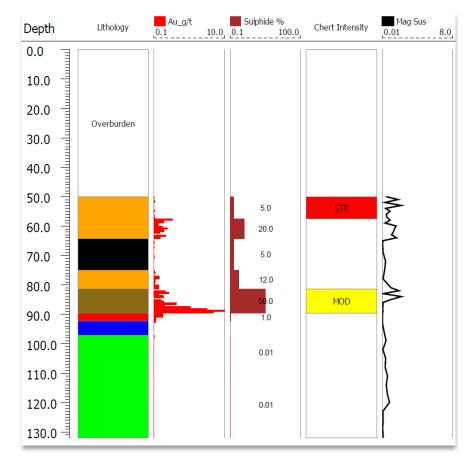







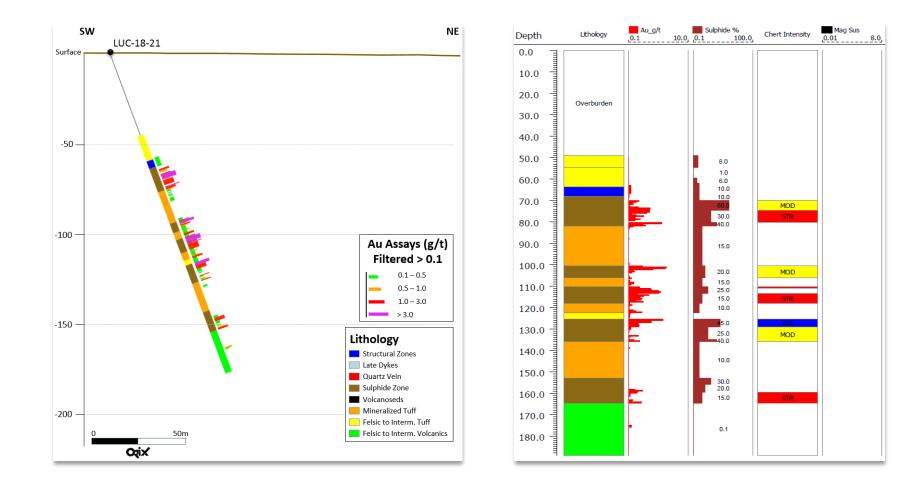
#### LUCAS GOLD PROJECT LUC 18-20 DRILL HOLE SECTION








#### LUCAS GOLD PROJECT LUC 18-21 DRILL HOLE SECTION





#### LUCAS TOWNSHIP PROPERTY COMPILATION DATABASE



#### Lucas Current Database for On and Off DATABASE SUMMARY Total Drillholes (Both on and off Property) 273 100% **Property Drillholes Diamond Drilling** 142 52% 120% 42% **RC** Drilling 116 100% 100% 95% Unknown Drilling Type 15 5% 100% 82% 80% 70% CONTAINED DATA All Drillholes (Both on and off Property) 273 100% 60% 49% 46% 42% Collar 273 100% 40% 95% 258 Survey Lithology 224 82% 20% Assays 192 70% AILDHINOPS (Both on and off... Mineralization 135 Alleration Structure Collar SUNIEY LIHOLOGY ASSENTS NINERalization Alteration 125 Structure 116

December 2018



# Lucas Gold Project

# Lucas Township

Management:

H. Vance White, President & Chief Executive Officer Randy Singh PGeo(ON), PEng(ON), VP Exploration & Project Development Corinna de Beer, Corporate Communications

> 2500 – 120 Adelaide St. W Toronto, Ontario Canada M5H 1T1

Phone: 416-214-2250 | Email: info@noblemineralexploration.com | Fax: 416-367-1954 www.noblemineralexploration.com