


TSX.V:NOB FWB:NB7 OTC.PK:NLPXF



FORWARD-LOOKING STATEMENT

Certain statements contained in this presentation that are forward-looking in nature are based on the current beliefs and assumptions of the Company's management.

When used in this presentation, the words "may," "could," "should," "anticipate," "believe," "estimate," "expect," "intend," "plan," "predict," and similar expressions and their variants may be used to identify forward-looking statements. Such statements are valid only as of today, and we disclaim any obligation to update this information.

These statements are subject to known and unknown risks and uncertainties that may cause actual future experience and results to differ materially from the statements made. These statements are based on our current beliefs and expectations as to such future outcomes.



& HISTORICAL ESTIMATES

TSX.V:NOB FWB:NB7 OTC.PK:NLPXF

- Exploration activities were conducted on Noble's Project 81 prior to the adoption of National Instrument 43-101 ("NI 43-101"), as well as more recently when NI 43-101 was in force.
- Historical Exploration results that pre-date the adoption of NI 43-101 do not comply with current definitions prescribed by NI 43-101 or the Canadian Institute of Mining, and are disclosed only as indications of the presence of nickel, VMS, gold and other minerals. The historical models and data sets used to prepare these historical estimates are not available to Noble, nor have they been verified under current standards. In order to verify these resources as current estimates, Noble will have to conduct additional exploration work to verify the historic data. An independent qualified person for the purposes of NI 43-101 has not done sufficient work to classify these historical estimates as a current mineral resources or mineral reserves and Noble is not treating the historical estimates as a current mineral resources or mineral reserves.
- For information concerning the historical results of exploration activities conducted on Project 81, readers are encouraged to review "NI 43-101 Technical Report on the Project 81 Area", a technical report prepared for the Company by Ulrich Kretschmar, Phd, PGeo., that is available on the Company's website (http://www.noblemineralexploration.com) and under the Company's profile on SEDAR (www.sedar.com). This is the most recent technical report prepared in respect of the Property, in accordance with National Instrument 43-101 (NI 43-101).
- Randy S.C. Singh, P.Geo. (ON), P.Eng (ON), Vice President, Exploration & Project Development for Noble Mineral Exploration Inc., is a "qualified person" as defined in NI 43-101, has reviewed and approved the disclosure of mineral exploration information contained in this presentation.



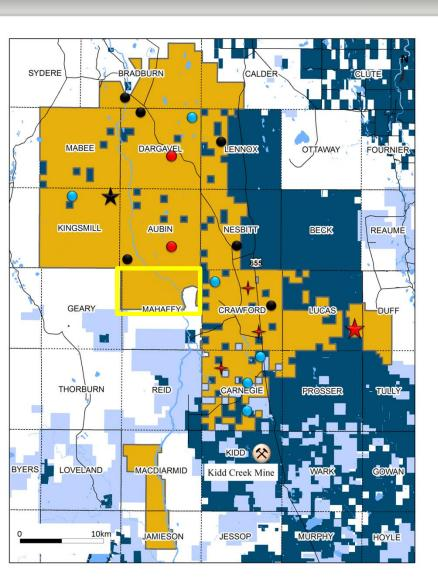
MAHAFFY PROPERTY - PRE AMBLE

- •Mahaffy Township Property comprises part of Project 81 is ~4,855 hectares contiguous staked mining claims located ~15-20 km north and west of the world class Kidd Creek Mine celebrating its 52nd year of production.
- •Modern Airborne Electromagnetic and Magnetic Geophysical Surveys were completed in summer/fall of 2018
- •2018 AirTEM Magnetic survey shows a strong magnetic body striking east-southeast for a distance of over 7 km and probably composed of a series of sills and/or layered intrusive units, some having a plunge to the east and steep southwesterly dip
- •There are two main EM conductor trends which occur near but not within magnetic features. These are likely altered structures such as faults that could host disseminated sulphide containing gold. The magnetic units, while not directly conductive, could host disseminated nickel, copper, and/or PGE.



NOBLE PROJECT 81 79,000 HECTARES LAND PACKAGE DRILL READY TARGETS

TSX.V:NOB FWB:NB7 OTC.PK:NLPXF

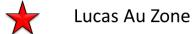








VMS Targets



Kingsmill Ni-Co
Deposit

Noble P81
Property Boundary

Other Claims

Other Patents

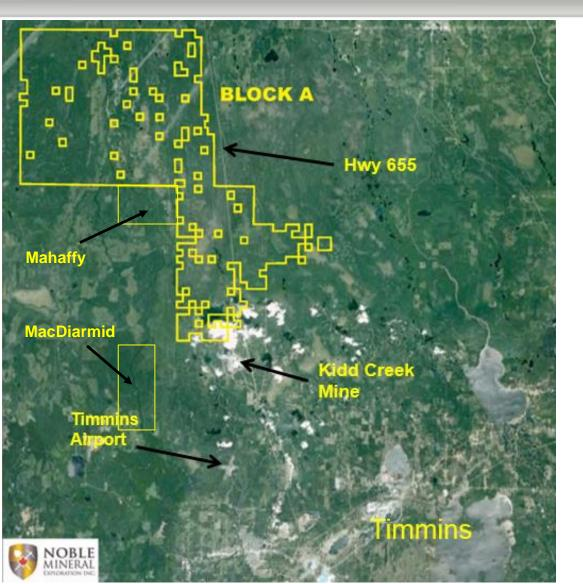
Project 81's Area
Play is a ~79,000 Ha
Land Package

Located approximately 30 km north of Timmins world famous for >75mm oz. of Au production

2-3 km north of the world class Kidd Creek Mine celebrating its 52nd year of continuous production having produced >150mm tonnes of ore



GOOGLE MAP SHOWING TIMMINS AREA INFRASTRUCTURE



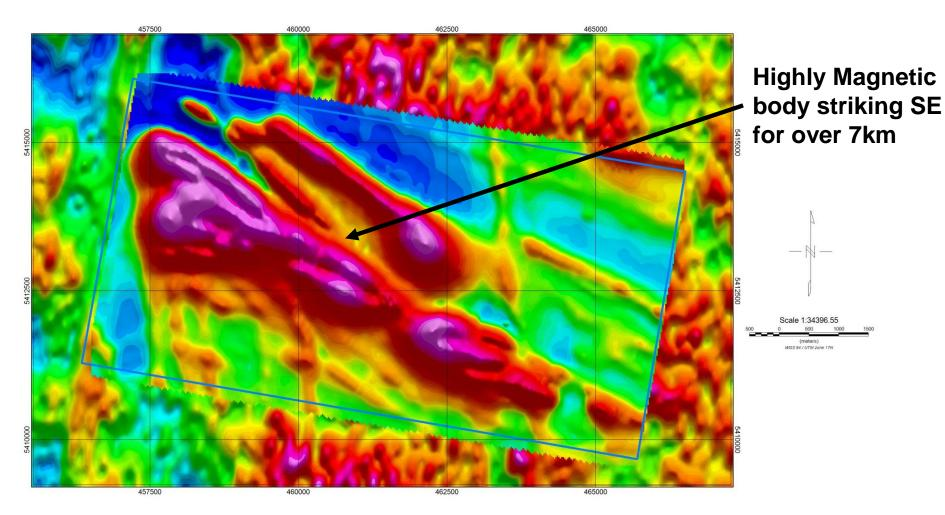
- Significant industry services, supplies and infrastructure in place in Timmins with access by paved Highway 655
- Ample access to power and water
- MoU signed with First Nations
- Drill programs proposed for fall/winter 2018-2019



MAHAFFY TOWNSHIP PROPERTY 2018 GEOPHYSICAL SURVEY SHOWING

TSX.V:NOB FWB:NB7 OTC.PK:NLPXF

MAGNETICS FEATURE (TMI))



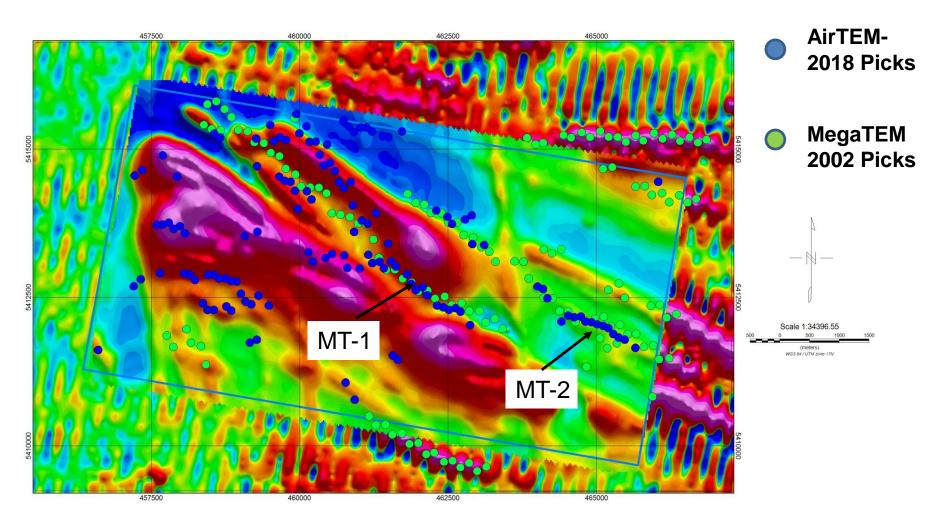


MAHAFFY TOWNSHIP PROPERTY 2018 & 2002 GEOPHYSICAL SURVEYS

SHOWING

TSX.V:NOB FWB:NB7 OTC.PK:NLPXF

EM TRENDS ON MAGNETIC MAP

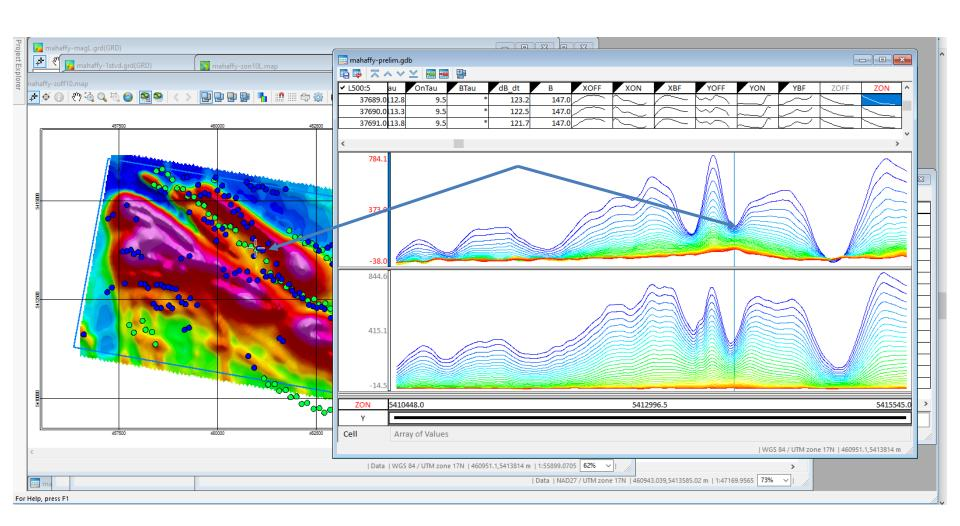





MAHAFFY TOWNSHIP PROPERTY 2018 GEOPHYSICAL SURVEY SHOWING

TSX.V:NOB FWB:NB7 OTC.PK:NLPXF

EM PICKS AND PROFILE

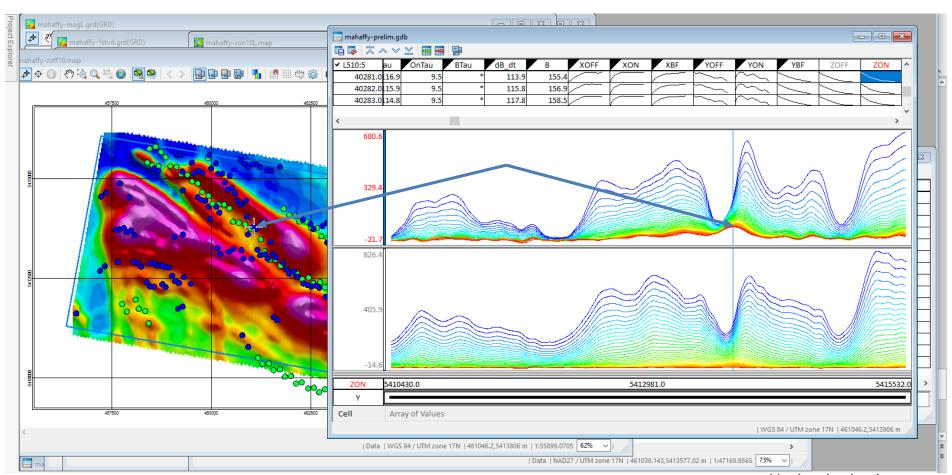




MAHAFFY TOWNSHIP PROPERTY 2018 GEOPHYSICAL SURVEY SHOWING

TSX.V:NOB FWB:NB7 OTC.PK:NLPXF

EM PICKS AND PROFILE

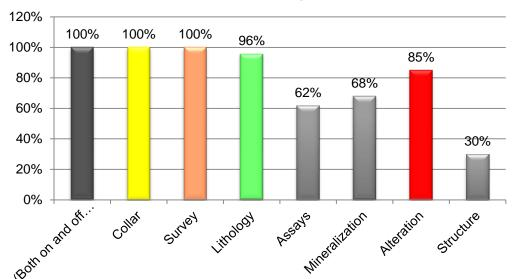




MAHAFFY TOWNSHIP PROPERTY COMPILATION DATABASE

47	100%
22	47%
25	53%
0	0%
47	100%
47	100%
47	100%
45	96%
29	62%
32	68%
40	85%
14	30%
	22 25 0 47 47 47 45 29 32 40

Mahaffy Township Current Database for On and Off Property Drillholes





Management:

H. Vance White, President & Chief Executive Officer
Randy Singh PGeo(ON), PEng(ON), VP Exploration & Project Development
Corinna de Beer, Corporate Communications

2500 – 120 Adelaide St. W Toronto, Ontario Canada M5H 1T1

Phone: 416-214-2250 | Email: info@noblemineralexploration.com | Fax: 416-367-1954 www.noblemineralexploration.com

TSX.V:NOB FWB:NB7 OTC.PK:NLPXF